

Today's Topics

- Greetings from South Florida!
- Scaling resilience planning
 - City Miami Beach
 - County Greater Miami & Beaches
 - Regional SE Florida Climate Compact
 - Sector Resilient Utilities Coalition
 - State Resiliency Florida
 - Global 100 Resilient Cities
- What does success look like?
- Q & A
- Thank you!











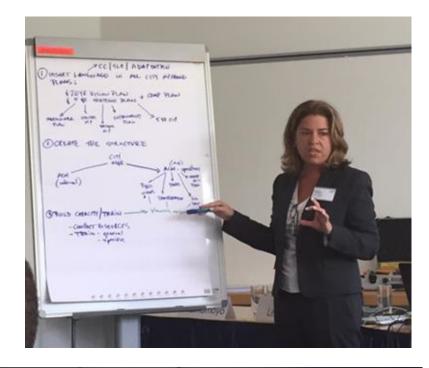




Pioneered by the Rockefeller Foundation

Chief Resilience Officer's Role

- Communicate
- Convene
- Coordinate
- Collaborate
- Connect the dots
- Keep moving from planning to action
- Break downs silos inside government
- Work across boundaties
- Wake up every morning and think about how to integrate resiliency into all of your operations





MIAMIBEACH RISING

Miami Beach – City Level

From Strategic planning To Resilience Strategy

Strategic planning is an organization's process of defining its strategy, or direction, and making decisions on allocating its resources to pursue this strategy.

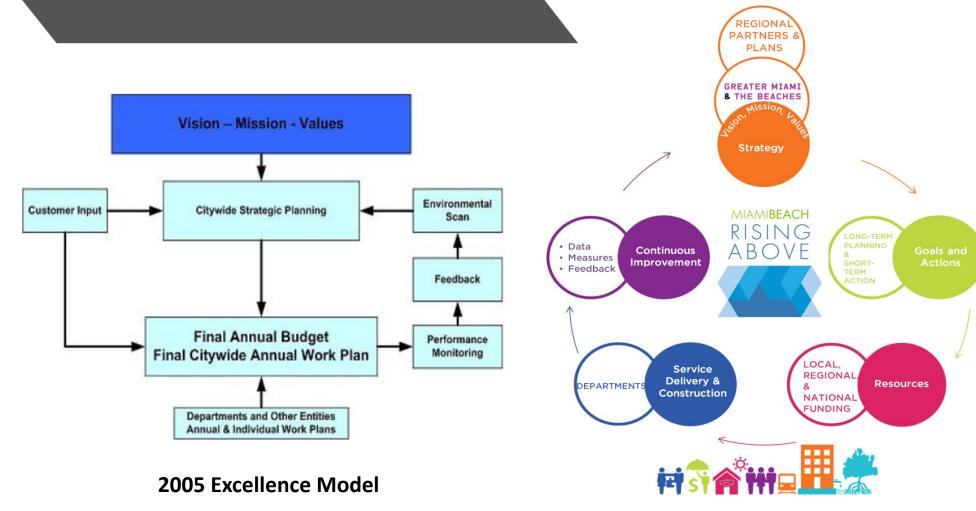
"It is the DIRECTION for accomplishing GOALS."

(last updated in 2015 via City Commission resolution)



From MB Strategic Plan

To Miami Beach Resilience Strategy



Through help from 100 Resilient Cities, Miami Beach is transitioning from a traditional strategic plan model to a more modern resilience strategy model.

Resilience Strategy Model

What are we doing in Miami Beach?

- Water, sewer, and drainage systems need to be redesigned, rebuilt, and maintained, with acknowledgement of accelerating sea level rise and the potential for higher storm surges and heavy rainfall events.
- Rising sea levels are one component of living with water. We need a good understanding of groundwater levels as well. Groundwater table levels have to be properly managed to provide sufficient protection from saltwater intrusion and manage flood risks from groundwater rise.



Miami Beach began an aggressive stormwater program in 2013, beginning with the Sunset Harbor neighborhood.



What are we doing in Miami Beach?

Land Use Code Updates

Miami Beach has adopted extensive land use amendments to guide future development. They will increase our resilience and reduce our risk from flooding.

Resolution Ordinance	Adopted	Summary
2014 – 28499	Feb 2014	Changes 0.5' (NAVD) to 2.7' (NAVD) for all tidal boundary conditions. Based on highest tidal events non-storm of 1.7' (NAVD).
2015-28921	Feb 2015	Establishes minimum elevation for crown of roads at 1' higher to 3.7' (NAVD) than the tail water elevation of 2.7' (NAVD) for specific projects .
2016-3987	Jan 2016	Increases single-family front and side-yard set back amendments to increase green space.
2016-4009	May 2016	Amends Chapter 54 by establishing freeboard: a minimum 1' and maximum 5' above FEMA base flood elevation, or have enough headroom in to raise the floor in the future.
2016-4010	May 2016	Establishes a base flood elevation (BFE) of 8.0' (NGVD) in areas that have a lower, 7.0', FEMA BFE.
2016-29454	Jun 2016	Amends Stormwater Management Master Plan to incorporate modifications to the standards for the construction of new roads, stormwater systems, and developments; which standards would incorporate higher elevations to reduce the risk of flooding; redefines the level of service and design storm; and defines minimum "future grade" and seawall heights.
2016-4027	Sep 2016	Amends Comprehensive Plan in order to improve the ability to mitigate the impacts of sea level rise and comply with Senate Bill 1094 by designating the city as an Adaptation Action Area.
2017-4121	Jul 2017	Amends RM-1 and RM-2 to include increased open space, reduced parking requirements, modifications to height, and yard elevations.
2017-4123	Jul 2017	Establishes sea level rise and resiliency review criteria within Land Development Regulations.
2017-4124	Jul 2017	Allows for buildings in Commercial and Town Center districts to be up to an additional 10' of height, provided that the first floor has a minimum of 12' from BFE plus maximum freeboard, to the top of the second floor slab. Also amends allowable height exceptions to incentivize sustainable roofing systems.

Miami Beach



What are we doing?

- Constructing green living shorelines.
 - **Extensive sand dunes** that minimize risk from storm surge and provide habitat.
- Using the ADAPT vulnerability assessment to increase resilience for City infrastructure.
- **Design guidelines for historic preservation** in the face of sea level rise and climate change.
- Unique and creative ways to help the community learn more, including an Adaptation Calculator and dynamic Resilience Open Houses.
- Dynamic surface/groundwater modeling.
- Last year hosted the U.S. Conference of Mayors, and is internationally recognized for its adaptation projects.

Miami Beach

What are we doing?

- Commission Committee on Sustainability and Resiliency.
- Mayor's Blue Ribbon Panel on Flooding and Sea Level Rise 2013-2017.
- Multi-year stormwater program that uses sea level rise projections.
- Systematically updating the land use and development code to incorporate climate adaptation and resilience, including increased freeboard, base flood elevation, roadway, ground, and seawall heights.
- Establishing a pool of contractors with the capacity to develop a business case analysis of the resilience program.
- Hosting an **Urban Land Institute Technical Assistance Panel** to provide recommendations to the stormwater resilience program.

"The City of Miami
Beach is committed
to adapting to sea
level rise, investing
in aging
infrastructure, and
using the best
available science to
do so."



Greater Miami & the Beaches – county level action, global resources

Resilient 305

Greater Miami & the Beaches unique partnership

Resilient GM&B is a collaboration among Miami-Dade County, City of Miami, and City of Miami Beach, created to respond to the region's major challenges.

In 2016, after a very competitive process of more than 400 applicants, GM&B was selected to join 100RC. With the support of 100RC, we are creating your resilience strategy!



Strategies & Plans

The **City Resilience Strategy** is the product of a process during which a city develops a better understanding of the challenges it faces; reviews its ability to address those challenges; and <u>unites</u> <u>people, projects, and priorities</u>, so that cities can collectively act on their resilience challenges.





Target release date: 2019

Our Member Cities

Following a highly competitive application process (1,000+ applications), 100RC selected a first group of cities in December 2013, announced the second in December 2014, and the third in May 2016





Southeast Florida
Climate Compact –
regional planning,
tools and capacity
building

Compact Background

- Miami Dade, Broward, Palm Beach and Monroe = 4 counties + 100 cities
- Adopted by all four counties by January 2010
- Called for:
 - Joint legislative policy development yearly
 - Regional GHG baseline done
 - Regionally consistent SLR mapping 2012, 2015, 2020 next
 - Preliminary Inundation Mapping done
 - Regional Climate Action Plan 2012 & 2017
 - Annual Leadership Summits
 - Regional capacity building workshops

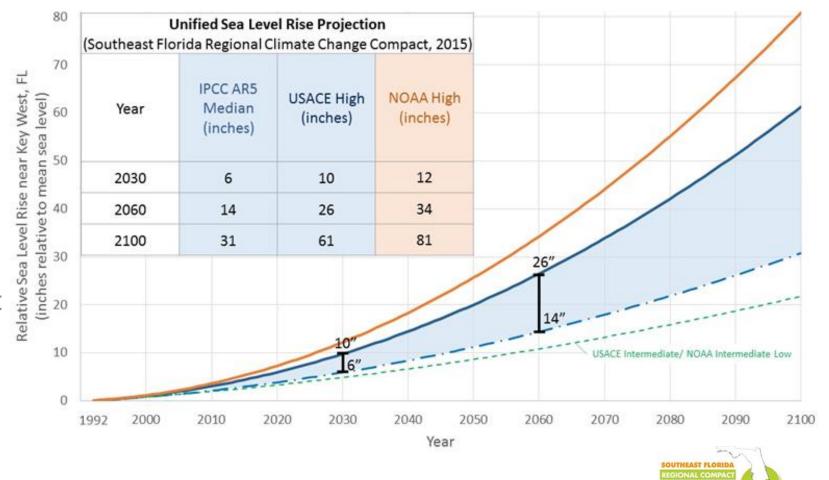
10th Annual Oct, 24 & 25 – Miami Beach Convention Center Join us!



What tools are we using?

SE FL Climate Change Compact

- Miami Beach participates in the Southeast Florida Regional Climate Change Compact.
- The Compact convenes scientists to develop unified sea level rise projections for Southeast Florida.
- Miami Beach adopted the projections in 2016 for planning purposes.





Resilient Utilities Coalition –



MISSION STATEMENT

By operationalizing resilience through interdisciplinary and integrated planning we are improving water quality, public health, the efficient use of resources, and ensuring responsible investments in our utilities.

Utility Resilience **Planning** Provide

Leadership in Measuring & **Benchmarking** Resilience

6 Organizing Goals

Foster Communications & Community **Partnership**



Foster Collaboration for **Integrated**

Vision:

We are resilient utilities in a

One Water coalition

Provide an Action-based and High Value **Membership** Structure

Advance water and energy conservation. alternatives, stewardship, and resource recovery


Build Awareness and Capacity to Operationalize Resilience




Resiliency Florida -Statewide

A non-profit organization made up of **public and private** partners dedicated to promoting the development of state and regional strategies and action plans to adapt to extreme weather and sea level rise.

Resiliency Florida **advocates** for increased investment by the state and federal governments for critical infrastructure, habitat protection, mitigation projects and development of adaptation responses throughout Florida.



What does success look like?





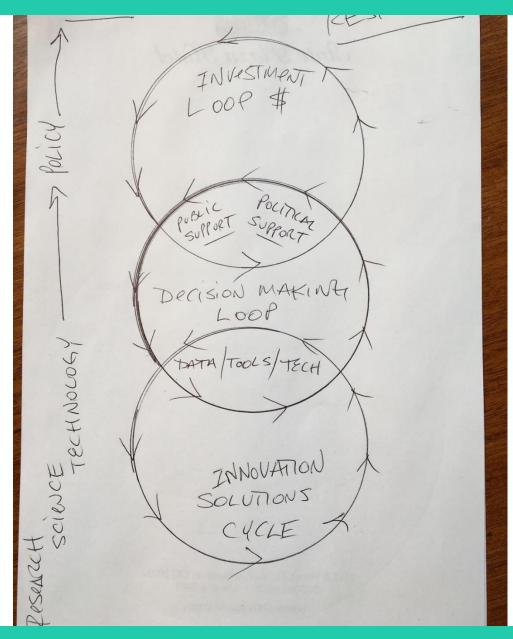
Integrated Planning



Collaboration



Investments and Innovations



dynamic

and

integrated

RESILIENCE

Lessons learned from...

- ✓ Elevate the issue
- Create the structure integrate into existing municipal operations
- ✓ Connect the dots break down silos between departments and disciplines
- Reinvent/modernize and challenge local government service delivery and operations
- √ Invest in staff capacity building
- ✓ Find opportunities, especially in disasters
- ✓ Draw connections and communicate constantly
- ✓ Use the best available data (science, engineering) you
 have at the time to make informed recommendations
 to decision makers
- ✓ Prioritize scarce dollars and make strategic capital investments towards projects that reduce risk and promote resiliency
- √ Foster relationships!











http://www.mbrisingabove.com/

We welcome you to a new Miami Beach web portal, our one stop shop for all city sustainability and resilience efforts from stormwater, to planning, land use and the environment.

http://www.southeastfloridaclimatecomp act.org/

Visit this site to learn more about our climate adaptation and mitigation work at the four county regional level.

http://resilient305.com/

Learn more about our partnership with 100 Resilient Cities and Greater Miami and the Beaches.





Resources

